



# LIBRARIES

UNIVERSITY OF WISCONSIN-MADISON

## **Atlas of Green County, Wisconsin : drawn from actual surveys and the county records : to which is added a rail road & sectional map of the state of Wisconsin. 1873**

Madison, Wisconsin: Harrison & Warner, 1873

<https://digital.library.wisc.edu/1711.dl/44Q4JRMOQPUSM86>

Based on date of publication, this material is presumed to be in the public domain.

For information on re-use, see

<http://digital.library.wisc.edu/1711.dl/Copyright>

The libraries provide public access to a wide range of material, including online exhibits, digitized collections, archival finding aids, our catalog, online articles, and a growing range of materials in many media.

When possible, we provide rights information in catalog records, finding aids, and other metadata that accompanies collections or items. However, it is always the user's obligation to evaluate copyright and rights issues in light of their own use.

ATLAS  
of  
GREEN CO.  
WISCONSIN  
HARRISON & WARNER.

**ATLAS**

OF

**GREEN COUNTY**  
**WISCONSIN,**

*DRAWN FROM ACTUAL SURVEYS  
AND THE COUNTY RECORDS*

*(To which is added)*

**A RAIL ROAD & SECTIONAL MAP**

of the State of

**WISCONSIN.**

*Published by*

**HARRISON & WARNER**

**MADISON, WIS.**

Eng<sup>d</sup> by Worley & Bracher,  
31 South 6<sup>th</sup> St. Phil<sup>a</sup>

**1873.**

Printed by H. J. Toudy & Co.  
529 Chestnut St. Philad<sup>a</sup>

*Oldach & Mergenthaler, Bookbinders,  
S. E. Cor. 4<sup>th</sup> & Cherry Sts. Philad<sup>a</sup>*

## TABLE OF CONTENTS.

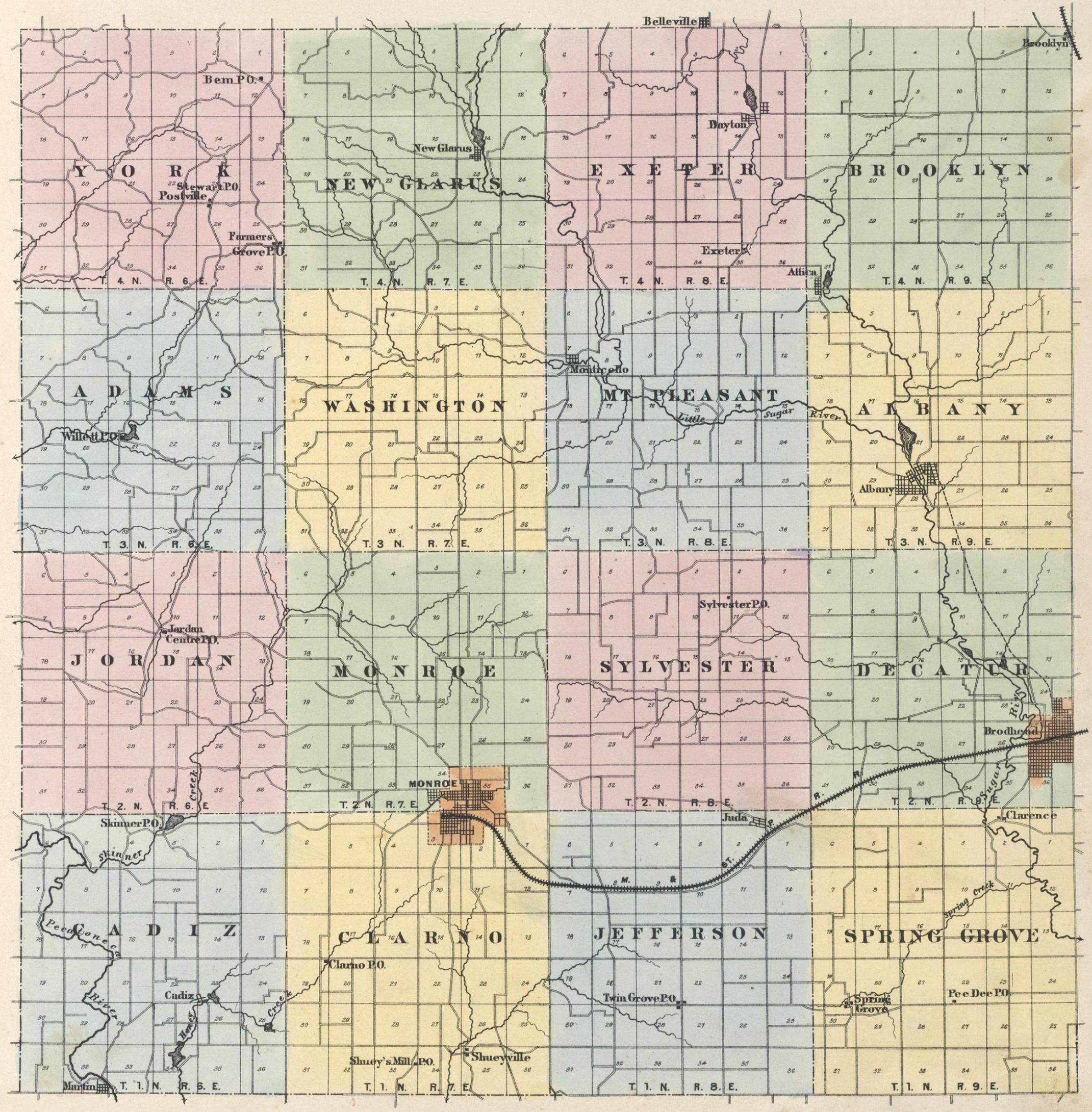
---

	PAGE		PAGE
Title . . . . .	1	Juda . . . . .	47
Contents . . . . .	3	Martin . . . . .	47
Table of Distances . . . . .	4	Monroe . . . . .	17
Outline Plan of Green County . . . . .	5	Monroe Village . . . . .	21, 22
Adams . . . . .	33	Monticello . . . . .	41
Albany . . . . .	39	Mt. Pleasant . . . . .	37
Albany Village . . . . .	41	New Glarus . . . . .	45
Attica . . . . .	47	New Glarus Village . . . . .	47
Brodhead . . . . .	31	Postville . . . . .	47
Brooklyn . . . . .	51	Shueyville . . . . .	47
Brooklyn Village . . . . .	47	Spring Grove . . . . .	13
Cadiz . . . . .	7	Spring Grove Village . . . . .	47
Cadiz Village . . . . .	47	Sylvester . . . . .	27
Clarno . . . . .	9	Washington . . . . .	35
Dayton . . . . .	47	York . . . . .	43
Decatur . . . . .	29	Territorial History of Wisconsin . . . . .	53
Exeter . . . . .	49	Population of Wisconsin, Census of 1870 . . . . .	54
Jefferson . . . . .	11	Railroad and Sectional Map of the State of Wisconsin . . . . .	56, 57, 58, 59
Jordan . . . . .	15		

*Air-line Distances*  
FOR  
**GREEN COUNTY, WISCONSIN.**

	Albany.	Attica.	Brodhead.	Brooklyn.	Cadiz.	Dayton.	Juda.	Martin.	MONROE.	Monticello.	New Glarus.	Postville.	Shueyville.	Spring Grove.
Albany . . . . .														
Attica . . . . .	5.0													
Brodhead . . . . .	6.9	11.9												
Brooklyn . . . . .	10.4	7.7	16.0											
Cadiz . . . . .	20.2	21.6	20.3	29.3										
Dayton . . . . .	9.1	4.1	16.0	7.2	23.7									
Juda . . . . .	8.8	12.6	7.0	19.2	13.4	16.4								
Martin . . . . .	23.2	24.5	23.0	32.1	3.0	26.5	16.1							
MONROE . . . . .	12.8	14.4	13.7	22.0	7.5	17.0	7.0	10.5						
Monticello . . . . .	8.4	5.8	14.2	13.2	17.0	6.9	11.7	19.7	10.5					
New Glarus . . . . .	12.6	8.4	19.0	13.5	20.3	6.3	16.9	23.0	15.0	5.2				
Postville . . . . .	17.4	14.0	23.0	19.7	18.2	12.5	19.0	20.2	15.0	9.0	6.3			
Shueyville . . . . .	16.8	19.5	15.3	26.8	6.1	22.4	8.5	8.1	5.7	16.2	20.6	20.4		
Spring Grove . . . . .	12.3	16.6	7.7	22.5	14.8	20.5	4.6	17.0	10.0	16.1	21.3	23.4	8.8	

# Outline Plan of **GREEN CO. WIS.**



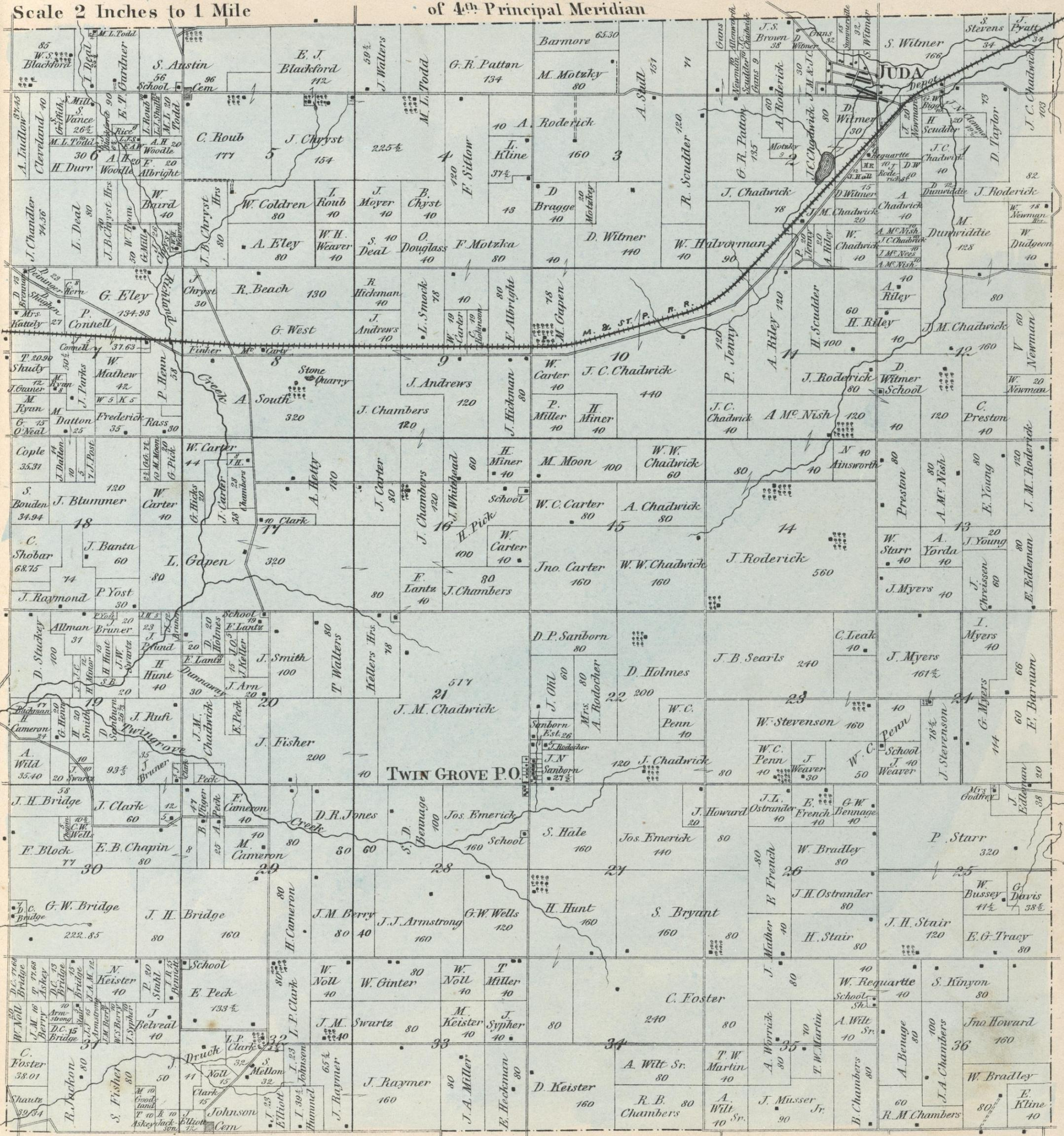




# JEFFERSON

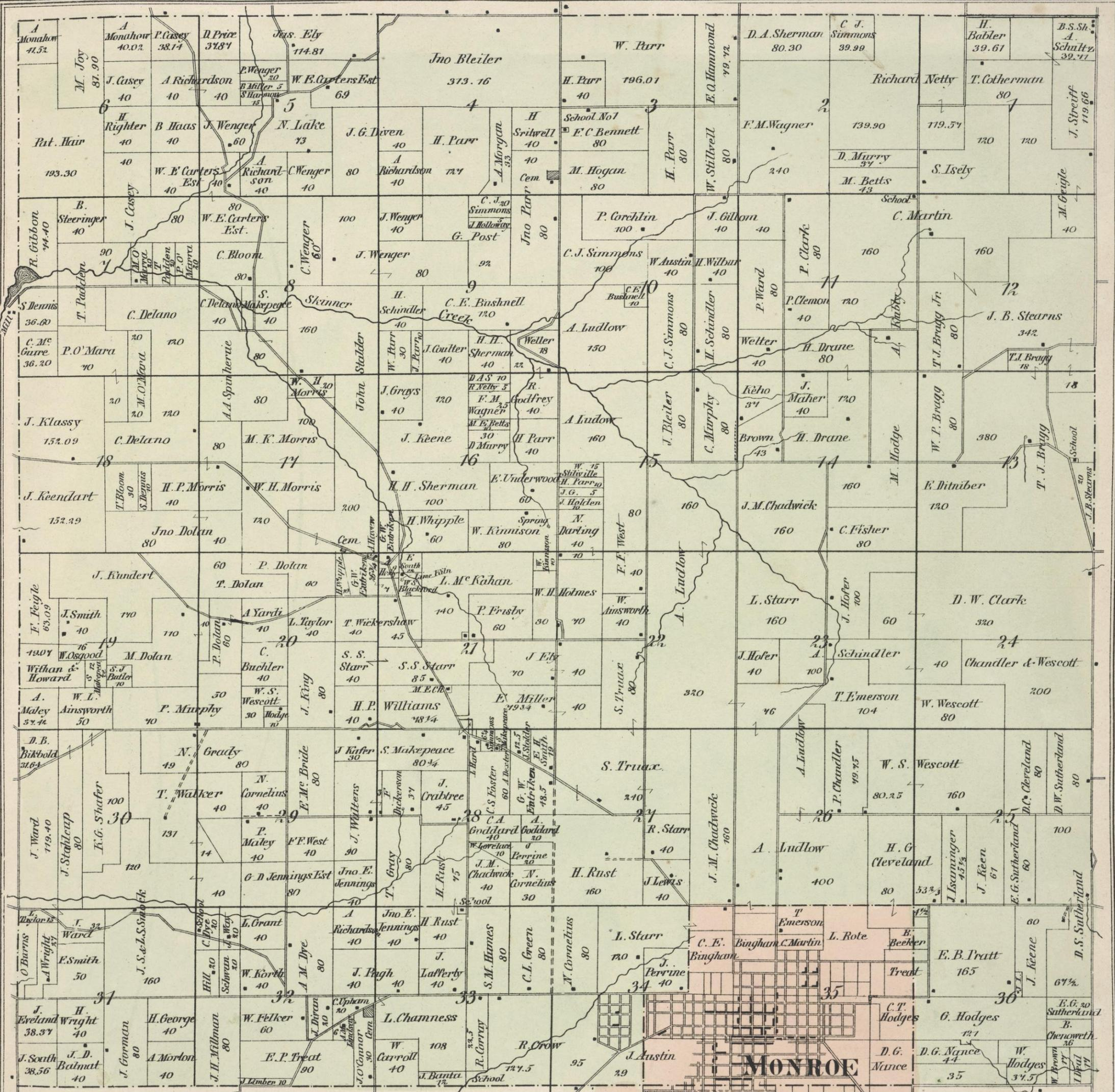
Township 1 North, Range 8 East  
of 4<sup>th</sup> Principal Meridian

Scale 2 Inches to 1 Mile









GREEN COUNTY ATLAS  
**MONROE**

Township 2 North, Range 7 East  
 of 4th Principal Meridian  
 Scale 2 Inches to 1 Mile.















# ALBANY

Township 3 North, Range 9 East

of 4th Principal Meridian

Scale 2 Inches to 1 Mile

